

FOR THE AMERICAS



URISA Caribbean GIS Conference

UN-GGIM International Forum on Disasters

Louis Brown

Presentation Overview

- Context of UNGGIM Americas WG-GIDRRCC
- Purpose of the WG
- Perspectives on disasters in Americas
- Perspectives on Climate Change
- Alignment with Global WG-GISD
- Next steps





Working Group GIDRRCC







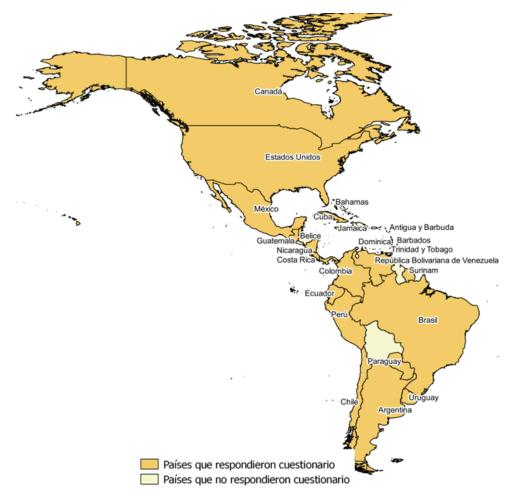
WG GIDRRCC Objective

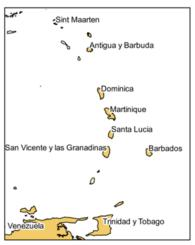
- Objective: to promote the use of geospatial information in policies, programs and projects for Disaster Risk Reduction and Climate Change
- Premise: to adopt a systems approach to integrate preparedness, prevention and mitigation, response and recovery, and to support the transition towards development, covering all aspects and phases of managing disaster risk





Disasters in Americas

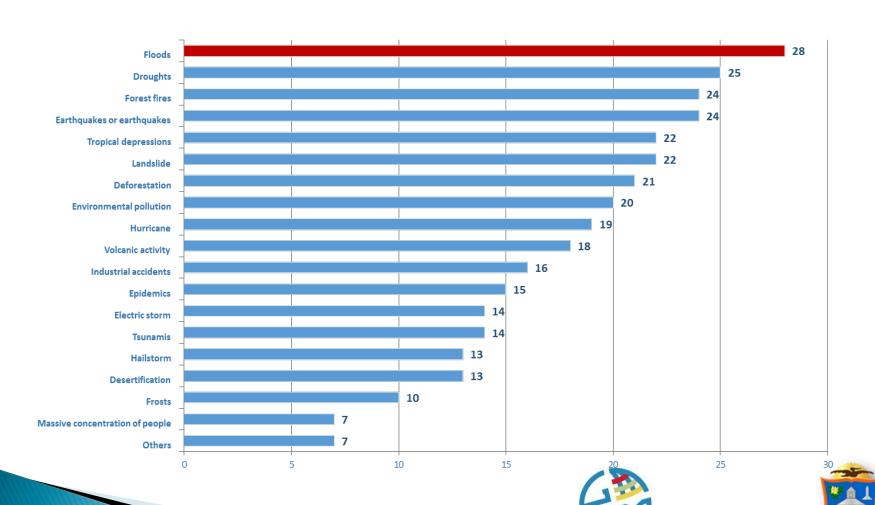








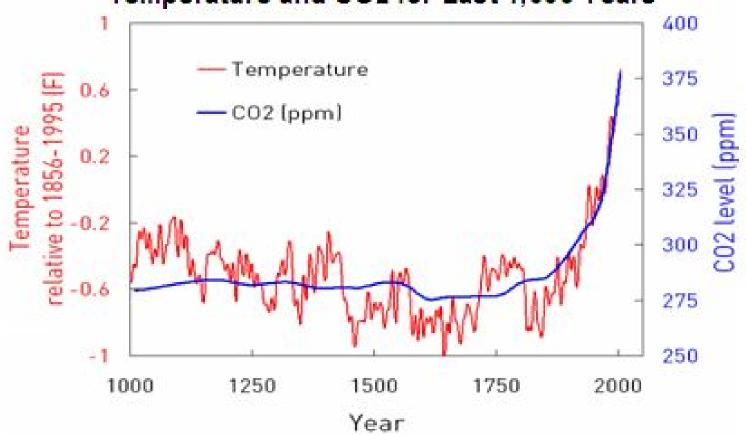
Disasters in Americas (2)



UN-GGIM:Americas

Climate Change

Temperature and CO2 for Last 1,000 Years



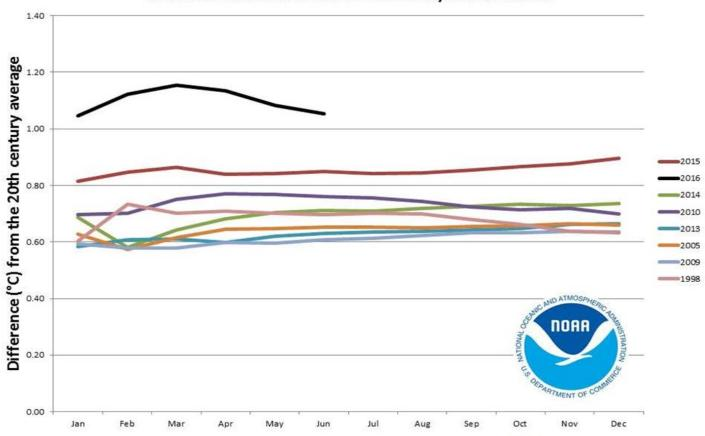




Climate Change (2)

Year-to-Date Global Temperature

for 2016 and the other seven warmest years on record







Alignment UNGGIM WG-GISD

➤ Goal:

Quality geospatial information and services are available and accessible in a timely and coordinated way to support decision-making and operations within and across all sectors and phases of the emergency cycle

Global and Regional Priorities for Action:

- ✓ Governance and Policies
- ✓ Awareness Raising and Capacity Building
- ✓ Data Management
- ✓ Common Infrastructure and Services
- ✓ Resource Mobilization





Next steps

- Working Plan for presentation at UN-GGIM Americas III (October 2016)
 - Leverage best practices as models
 - Sharing information and services



